# OLIVE ESTATE HILL STREET BLOCK HEARING | ATTACHMENT A

ADDITIONAL GRAPHIC ATTACHMENT

VISUAL SIMULATIONS AND SETBACKS FROM ADJOINING NEIGHBOURS



## **CONTENTS**

### **VISUAL SIMULATIONS**

Page 03	Photo Location Map + Boundary Setback Plan
Page 04	Submitter 01 - No. 5 Brenda Lawson Way
Page 09	Submitter 02 - No. 3 Hillplough Heights
Page 13	Submitter 03 - No. 5 Hillplough Heights
Page 21	Submitter 04 - No. 381 Hill Street
Page 27	Submitter 05 - No. 3 Brenda Lawson Way
Page 32	Submitter 06 - No. 2 Brenda Lawson Way
Page 36	Submitter 07 - No. 21 Fawdan Way
Page 41	Submitter 08 - No. 28 Fawdan Way

#### Viewpoint Details:

Date of Photographs: 17th March 2021
Taken by: Liz Gavin (nee Kidson)
Camera: Canon 400ESO Representing 50mm lens
Panoramic stitched using Photoshop CS6

Panoramic stitched using Photoshop CS6 Viewing distance : 500mm from sheet

#### Visual Simulation Descriptions:

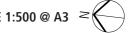
VISUAL SIMULATION A - application before the Commissioners at the time of the hearing.

VISUAL SIMULATION B - relates to adjusted application. Please refer architectural set (Graphic Attachment B) for levels.


VISUAL SIMULATION C - is an example of a complying building that could occur within the daylight angles and setbacks; and permitted heights of the TRMP.




2058 30.03.2021









No. 5 Brenda Lawson Way (the Goodman / Lukacs property)



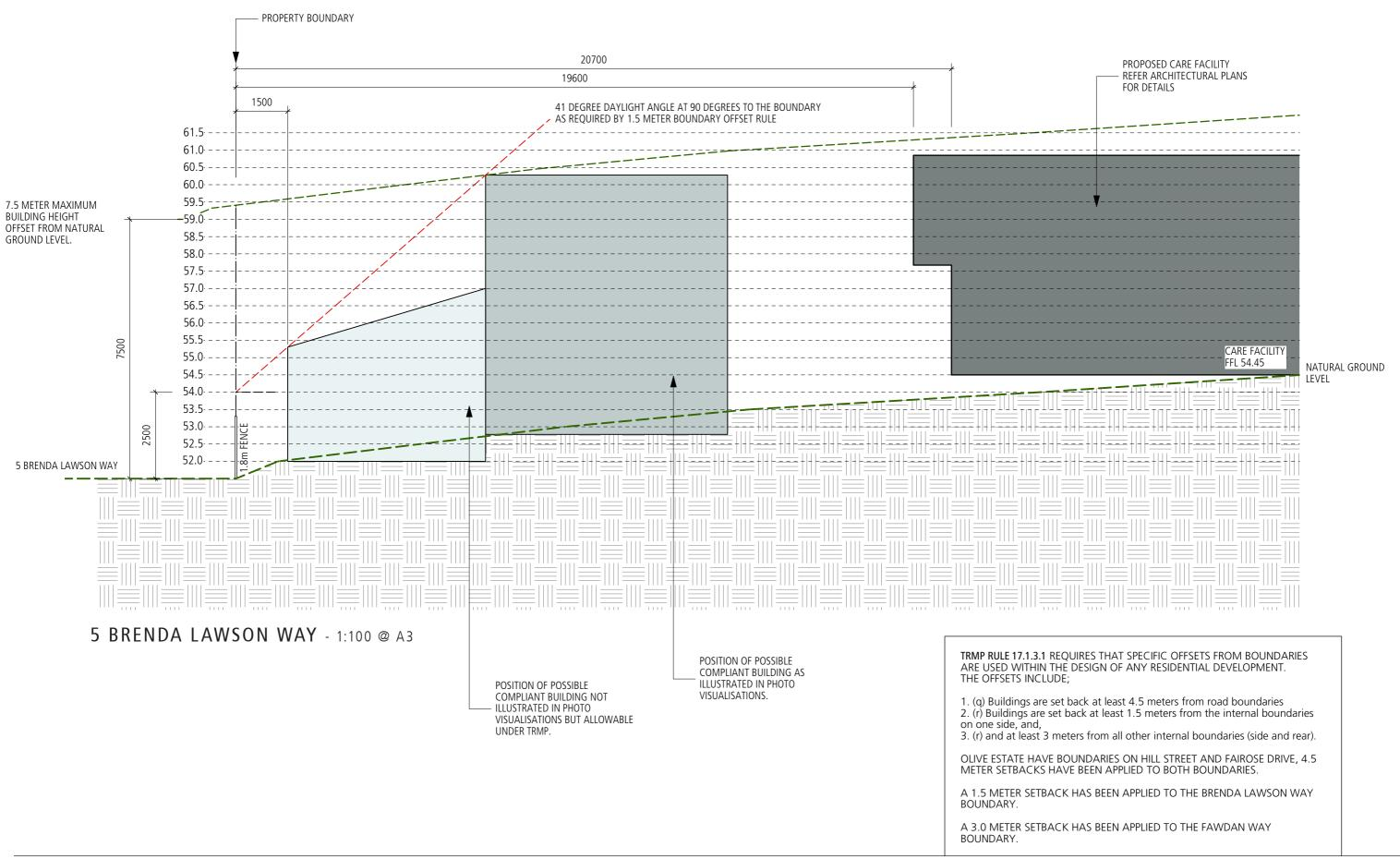
No. 5 Brenda Lawson Way (the Goodman / Lukacs property)



No. 5 Brenda Lawson Way (the Goodman / Lukacs property)



canopy

























No. 5 Hillplough Heights (the Medlicott/Swift property)







Note: Backdrop is indicative only due to intervening vegetation (see existing view)

No. 381 Hill Street (the Bagnall property)



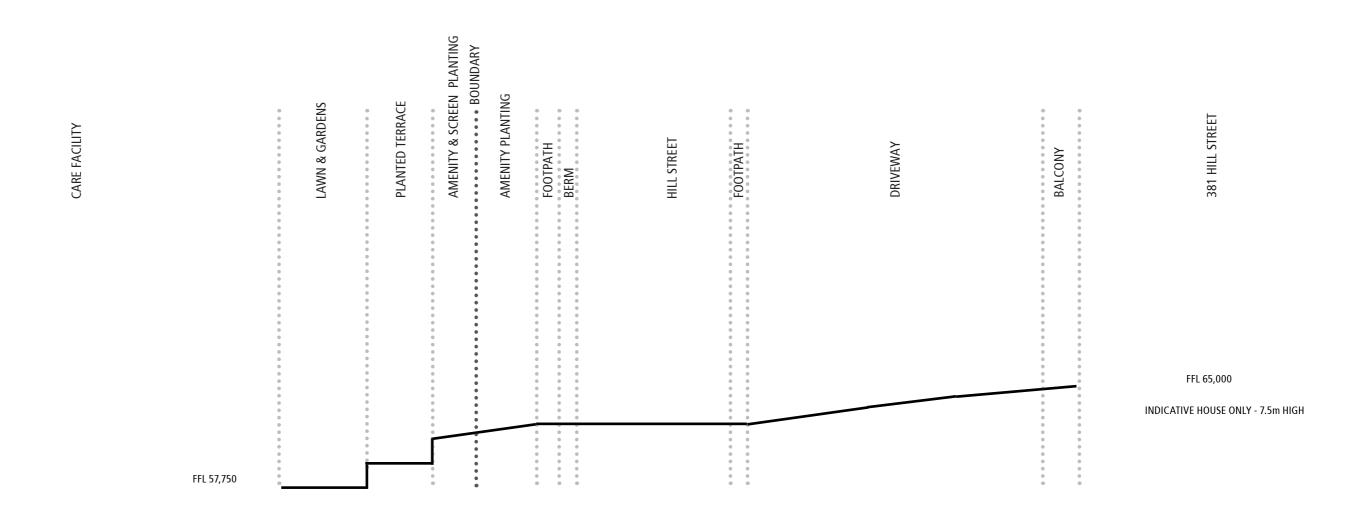
Note: Backdrop is indicative only due to intervening vegetation (see existing view)

No. 381 Hill Street (the Bagnall property)



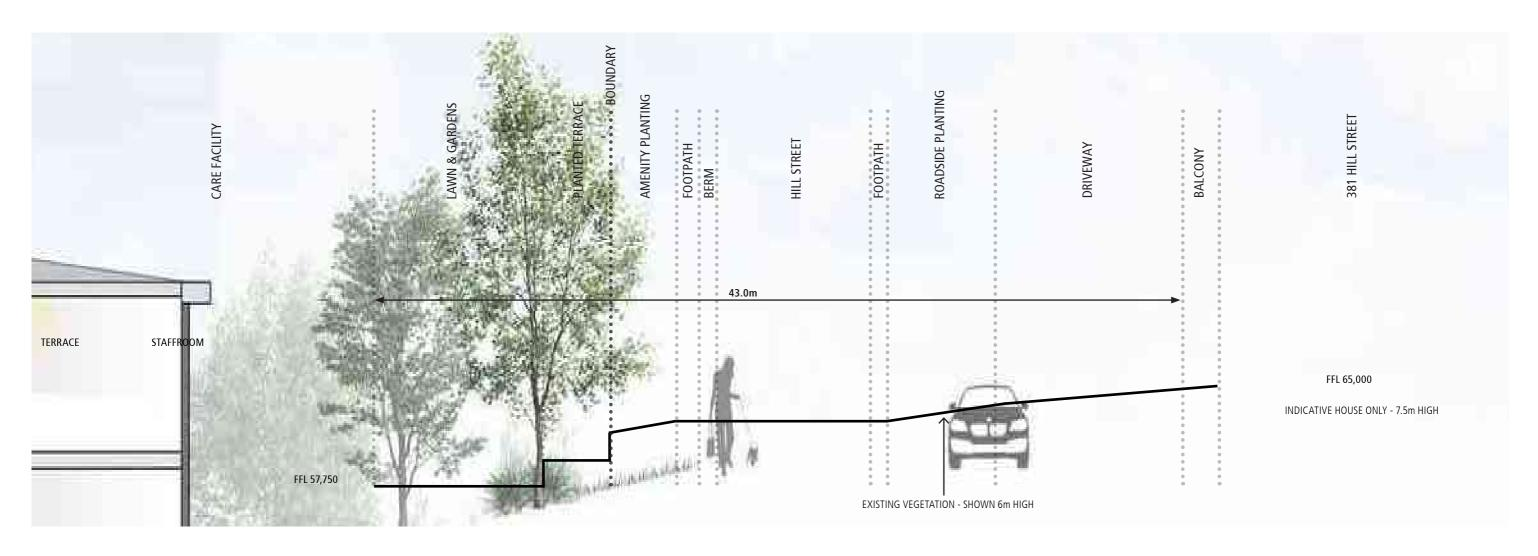
Note: Backdrop is indicative only due to intervening vegetation (see existing view)

No. 381 Hill Street (the Bagnall property)



## 381 HILL STREET


NOTE: TREE SIZES ILLUSTRATED ON ELEVATIONS ARE BASED ON 10 YEARS OF GROWTH FROM TIME OF PLANTING. SPECIES ON HILL STREET ARE TO BE SMALL TO MEDIUM SIZED WITH TYPICAL MATURE HEIGHT OF 8.0m



## 381 HILL STREET

NOTE: TREE SIZES ILLUSTRATED ON ELEVATIONS ARE BASED ON 10 YEARS OF GROWTH FROM TIME OF PLANTING. SPECIES ON HILL STREET ARE TO BE SMALL TO MEDIUM SIZED WITH TYPICAL MATURE HEIGHT OF 8.0m

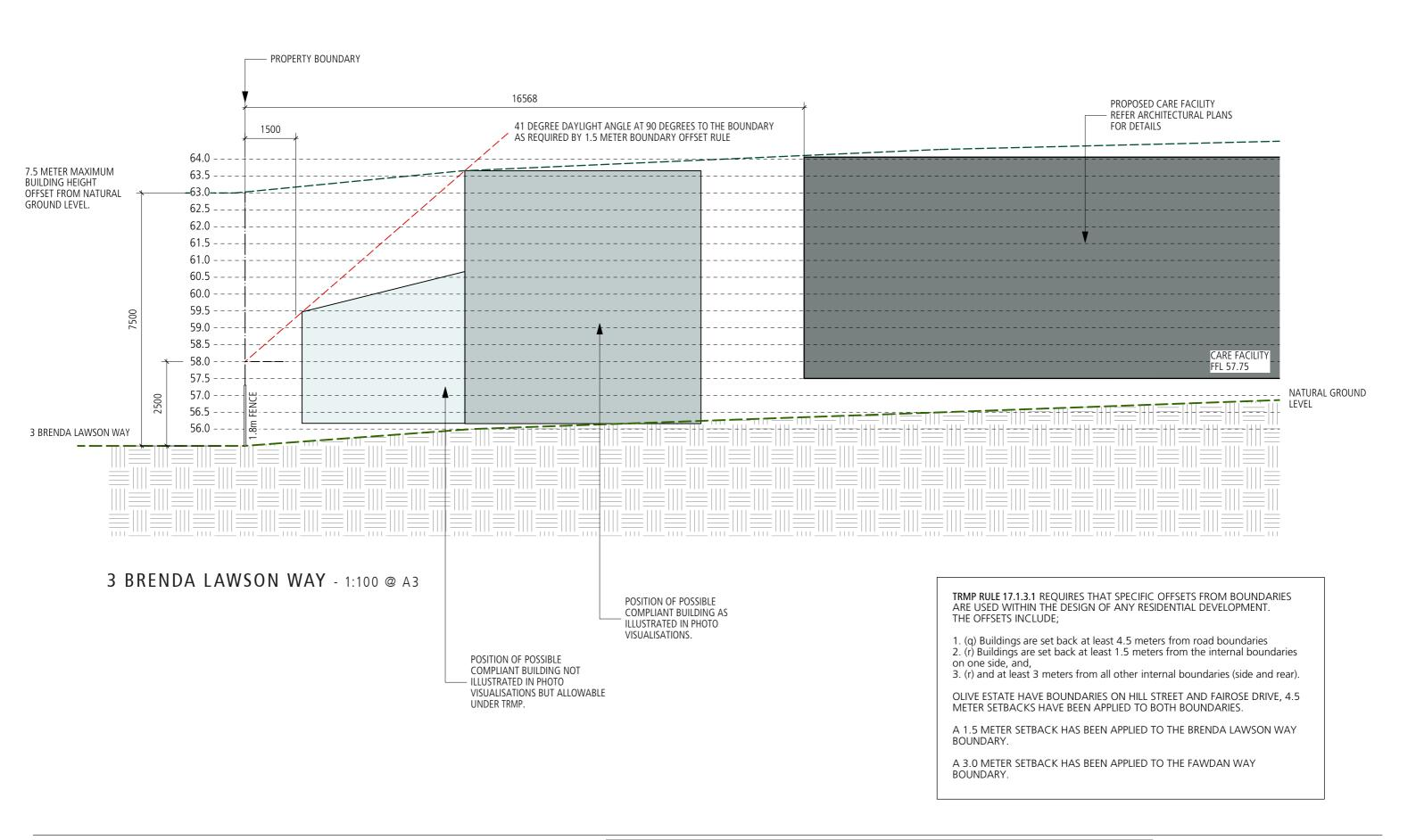






No. 3 Brenda Lawson Way (the McDouall property)


























No. 28 Fawdan Way (Janet Sullivans property)



