

WORKSHOP MATERIAL

Date of Release: 27 April 2023

Workshop: Resource Management Act Reform Submissions – All Councillors

Date: Tuesday, 24 January 2023

Item	Released Information	Page
1.	Introduction to Resource Management Act and Plan Making	2







Thriving and resilient Tasman communities



Agenda

- 1. What the RMA* is, how it works and what it means for local planning
- 2. Tasman's RMA plans
- 3. How the RMA and Local Government Act plans work together
- 4. Role of Council in Plan Making

*RMA = Resource Management Act 1991



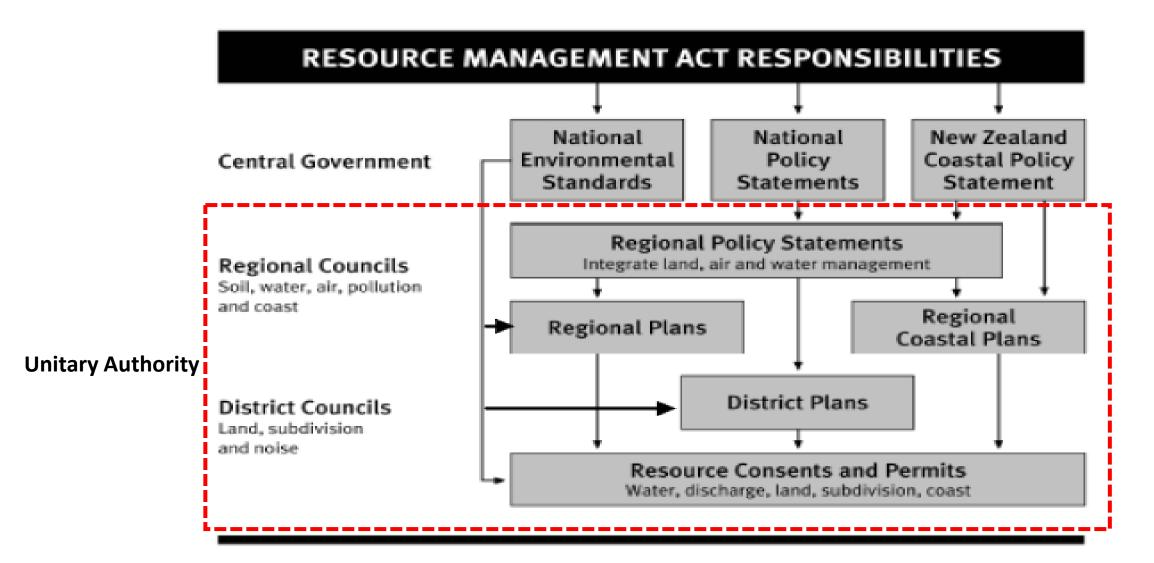
1. What the RMA is, how it works and what it means for local planning

The Resource Management Act 1991....

- Replaced Town and Country Planning Act & 103 individual pieces of legislation
- Primary purpose: sustainable management of natural and physical resources
- Covers allocation and use of land, air, water, coast and the provision of infrastructure in conjunction with LGA
- Balancing private use with public good – short and long term



How the RMA works



What does it mean for local planning?

- Requirement to produce resource management plans:
 - Tasman Regional Policy Statement (TRPS)
 - Tasman Resource Management Plan (TRMP)

District Plan

Regional Plans

- Sets the legal framework for: resource consenting, compliance and some monitoring activities
- Required to be reviewed on regular basis 10 yrs
- Tertiary legislation

2. Tasman's RMA Plans





Brief history of planning in Tasman

- 1989 Series of amalgamation of Boroughs, County Councils and Catchment and Water boards
- 1992 Created 3 Unitary Authorities in the Top of the South
- Notified first RMA Plans (TRMP) in 1996
- TRMP has been changing ever since... (75 plan changes to date)
- Comprehesive review commenced 2019 (Tasman Environment Plan)
- Iwi environmental management plans for Te Tau Ihu





Planning Documents in Tasman

- Nelson Tasman Future Development strategy
- 30-year urban growth strategy
- Tasman Regional Policy Statement (TRPS)
- Tasman-wide significant resource management issues & how we'll address them
- Tasman Resource Management Plan (TRMP)
 - Combined Regional, Coastal and District Plan



Planning Documents in Tasman



- Nelson Tasman Future Development strategy
 - 30-year urban growth strategy
 - Blueprint for our towns
 - Informs Long Term Plan and Infrastructure strategy





Planning Documents in Tasman



- Tasman Regional Policy Statement (TRPS)
- Tasman-wide significant resource management issues & how we'll address them
- Tasman Resource Management Plan (TRMP)
 - Combined Regional, Coastal and District Plan
 - 2 text volumes + planning maps
 - 6 parts 5 split by resource:
 - 1. Intro, meanings of words, etc
 - 2. Land
 - 3. Coastal
 - 4. Rivers and Lakes
 - 5. Water
 - 6. Discharges



What does the TRMP do?

- Seeks to create sustainable, functional and pleasant communities to live in...
- Protects health, amenity, and wellbeing for people and the environment from adverse effects
- Allocates public resources
- Provides planning framework to enable regional economic development
- Gets us from where we are now, to where we want to be with managing resources...
- It's the rule book for environmental management in Tasman



What must the TRMP include?

RMA dictates some content:

- Identifies matters that Council must protect, recognise and provide for via its plans
- Primary purpose: to promote the sustainable management of natural and physical resources.
- Matters of national importance
- Policies and policy direction through National Policy Statements

Matters of national importance

- the preservation of the natural character of the coastal environment (including the coastal marine area), wetlands, and lakes and rivers and their margins
- the protection of outstanding natural features and landscapes
- the protection of areas of significant indigenous vegetation and significant habitats of indigenous fauna
- the maintenance and enhancement of public access to and along the coastal marine area, lakes, and rivers

Protect from inappropriate subdivision, use, and development

Matters of national importance

- the relationship of Maori and their culture and traditions with their ancestral lands, water, sites, wāhi tapu, and other taonga
- the **protection** of historic heritage
- the **protection** of protected customary rights
- the management of significant risks from natural hazards.



Translates to content in TRMP:

1. Activities on land:

- Amenity
- Urban settlements
- Rural activities
- Margins of lakes, rivers, wetlands and coast
- Landscapes, significant natural areas, heritage buildings and protected trees
- Infrastructure and transportation
- Natural hazards and land disturbance
- Reserves
- Designations







TRMP content continued

2. Coastal marine area

- Disturbance of, or deposits on the foreshore or seabed – natural processes and habitats
- Any **structures** erect, place, extend, remove or demolish etc
- Occupation of the coastal marine area, and impacts on access
- Activities in the coastal marine area includes amenity (noise, visual) natural character, historic heritage
- Aquaculture
- Natural hazards and hazardous substances



TRMP content continued

- 3. Rivers and lakes
- activities on the surface
- disturbance, deposition or reclamation / drainage of any bed
- structures in or on the bed
- introducing any plant

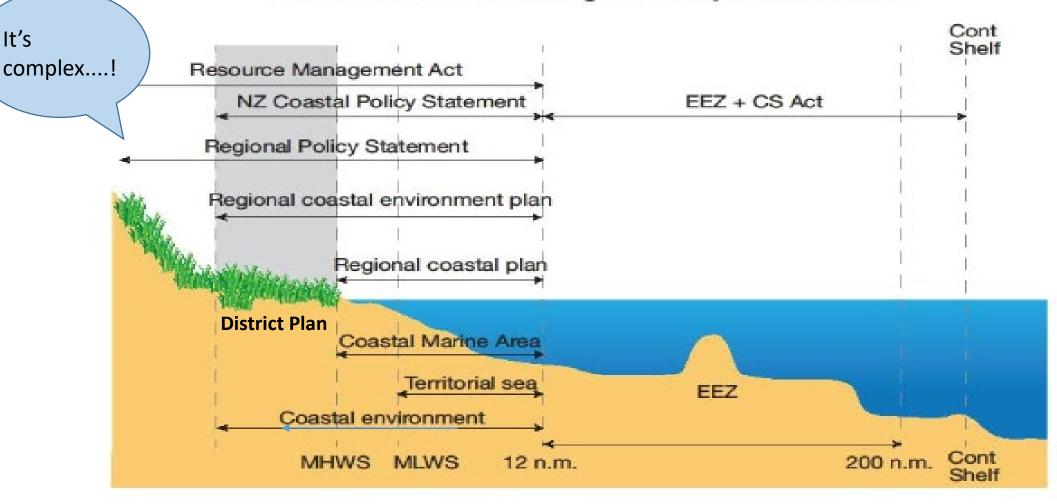
4. Water

• taking, use, damming or diverting freshwater

- 5. Discharges of contaminants
- to land and freshwater; to air and to the coast



RMA coastal management jurisdictions



MHWS = Mean High Water Springs MLWS = Mean Low Water Springs

EEZ = Exclusive Economic Zone

Cont Shelf = Continental Shelf

It's

EEZ + CS Act = Eclusive Economic Zone + Continental Shelf (Economic Effects) Act 2012 n.m. = nautical miles




Implementation - Resource consents

- TRMP sets out rules and context (objectives and policies) for resource consents
- Activity classification


permitted controlled restricted discretionary discretionary complying

- Status informs process, what we can look at, public participation and the decision
- Public participation in the RMA plan making gives legitimacy to using the TRMP rule provisions to guide Council decisions
- We also have national environmental standards and national policy statements





The Meadows – March 2019



The Meadows – May 2021



Future Development Strategy



About the FDS

- National Policy Statement on Urban Development
- Joined up strategic planning shared between Nelson & Tasman
- High level strategy to indicate growth areas suitable for housing & business
- 30 year time frame: 2022 2052
- Low, medium & high growth scenarios
- Adopted August 2022 by the Nelson Tasman Joint Committee
- Informs many of Council's plans and strategies



3. How the RMA and Local Government Act plans work together



RMA intersects with multiple other legislation:

- Building Act
- Conservation Act
- Biosecurity Act
- Reserves Act
- Public Works Act
- Land Transport Act
- Treaty Settlement Act

- Marine and Coastal
 Area Act
- Local Government Act
 and
- Many, many more.....



The Local Government Act

- Drives Long Term Plans (LTP), Infrastructure Strategies, Financial Strategies
- Sets framework for work programes (AMPs), Annual Plans and Reports
- Rating policies, Significance and Engagement Policy, Development Contributions, Charges etc
- Provides process requirements for other strategies and policies

Different legislation, developed at different times, under different governments = Different processes





FUTURE DEVELOPMENT STRATEGY



LTP funds and RMA plans regulate Council responses to issues



The FDS in context

FUTURE LONG TERM PLAN

- · Financial Strategy
- Infrastructure Strategy
- Activity Management Plans

ANNUAL PLAN & REPORT

COUNCIL POLICIES

Regional Land Transport Strategy

- · Open Space Strategy
- Regional Economic Development Strategy

CURRENT LONG TERM PLAN

NPS-UDC EVIDENCE

- Housing and Business
 Development Capacity Assessment
 [PB1-5] three-yearly
- Monitor Market Indicators [PB6] quarterly
- Use price efficiency indicators [PB7]
- Feasibility Testing [PC1-2]

GROWTH MODEL

Settlement Area Reports and Structure Plans

NELSON TASMAN FUTURE DEVELOPMENT STRATEGY

Prepared by June 2019

COMMUNITY ENGAGEMENT

Seek feedback from Community under LGA

DRAFT FUTURE DEVELOPMENT STRATEGY





REGIONAL POLICY STATEMENTS

RESOURCE MANAGEMENT PLANS

HOUSING ACCORDS

ASSET MANAGEMENT PLANS

LAND DEVELOPMENT MANUAL

STAKEHOLDER GROWTH CONSULTATION

- Iwi
- New Zealand Transport Agency (NZTA)
- Ministry of Education (MoE)
- Ministry for Primary Industries (MPI)
- Ministry for Business, Innovation and Enterprise (MBIE)
- Nelson Regional Development Agency (NRDA)
- Port of Nelson
- Nelson Airport
- Developers
- NMDHB
- Housing NZ

4. Role of Council in Plan Making



Making LGA and RMA plans in local communities...

- Community aspirations and environmental data shape outcomes
- Political decisions on resource allocation vs public good; short and long timeframes; certainty vs precautionary
- Iwi Trust roles in plan making
- Wide range of competing views within our community to balance
- Decision-making on direction setting and hearings
- Quasi and full legal processes along the way
- Environment Court and higher courts also decision-makers for RMA plans – but not LTP



Councillors' role in Plan changes and review

Governance

- Decide scale and speed of project
- High level direction setting on issues and draft provisions (workshops)
- Reflect views of communities
- Consultation support

Decision making

- Scope of review/plan change
- Approval of planning documents for public release
- Hear and decide on plan changes





Why review?

- Changing environment, changing community, changing Issues
- Legislative duty; errors, RMA reform and case law
- Improving functionality and useability
- Reputation: out of date policy creates uncertainty and costs
- Complexity and Scale






Key Issues









Biodiversity/ Biosecurity

Freshwater

Population Growth

CC/Natural Hazards





What next?

- Further changes to the TRMP
 - Growth PCs
 - Deferred zoning PC
- Agree priorities for Tasman
- Decide on when to move to new system
 - What we do with TEP
- Combined plans with Nelson
- Separate regional planning committee





