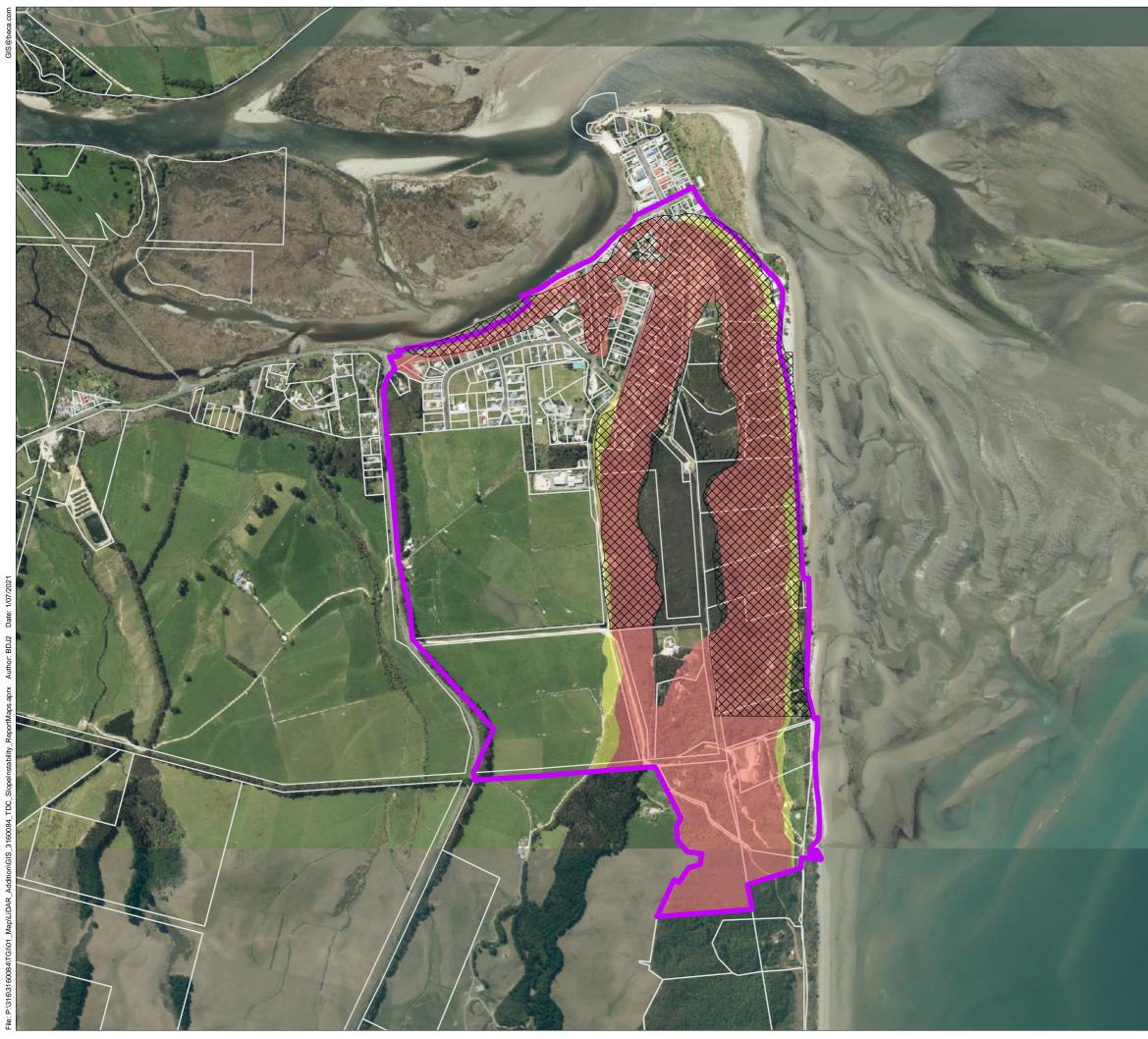
Collingwood Maps

iii Beca



## Collingwood Slope Instability Susceptibility Area

Map: Overview Page 1 of 3

# Legend

Study Area

NZ Property Titles

Existing TRMP SIRA Overlay

Slope Instability Susceptibility Areas

Areas potentially susceptible to slope instability

Areas potentially susceptible to debris run out


A1 **B1** 

This map contains data derived in part or wholly from sources other than Beca, and therefore, no representations or varianties are made by Beca as to the accuracy or completeness of this information.

Map intended for distribution as a PDF document. Scale may be incorrect when printed.

Contains information sourced from LINZ. Crown Copyright Reserved. Contains Data sourced from Tasman District Council.

Aerials Sourced from the LINZ Data Service and licensed for re-use under the Creative Commons Attribution 4.0 New/Zealand licence , Land Information New Zealand, Eagle Technology





## Collingwood Slope Instability Susceptibility Area

Map: A1	Page 2 of 3	
	ruge z or o	

# Legend

Study Area

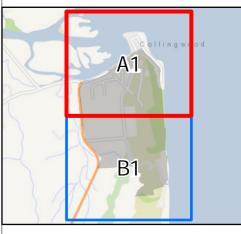
NZ Property Titles

Existing TRMP SIRA Overlay

Slope Instability Susceptibility Areas

Areas potentially susceptible to slope instability

Areas potentially susceptible to debris run out




This map contains data derived in part or wholly from sources other than Beca, and therefore, no representations or varianties are made by Beca as to the accuracy or completeness of this information.

Map intended for distribution as a PDF document. Scale may be incorrect when printed.

Contains information sourced from LINZ. Crown Copyright Reserved. Contains Data sourced from Tasman District Council.

Aerials Sourced from the LINZ Data Service and licensed for re-use under the Creative Commons Attribution 40NewZealand licence , Land Information New Zealand, Eagle Technology





## Collingwood Slope Instability Susceptibility Area

age 3 of 3

# Legend

Study Area

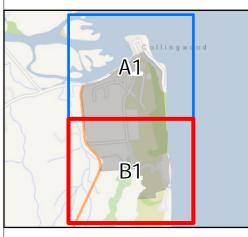
NZ Property Titles

Existing TRMP SIRA Overlay

Slope Instability Susceptibility Areas

Areas potentially susceptible to slope instability

Areas potentially susceptible to debris run out



This map contains data derived in part or wholly from sources other than Beca, and therefore, no representations or varianties are made by Beca as to the accuracy or completeness of this information.

Map intended for distribution as a PDF document. Scale may be incorrect when printed.

Contains information sourced from LINZ. Crown Copyright Reserved. Contains Data sourced from Tasman District Council.

Aerials Sourced from the LINZ Data Service and licensed for re-use under the Creative Commons Attribution 4.0 New/Zealand licence , Land Information New Zealand, Eagle Technology

