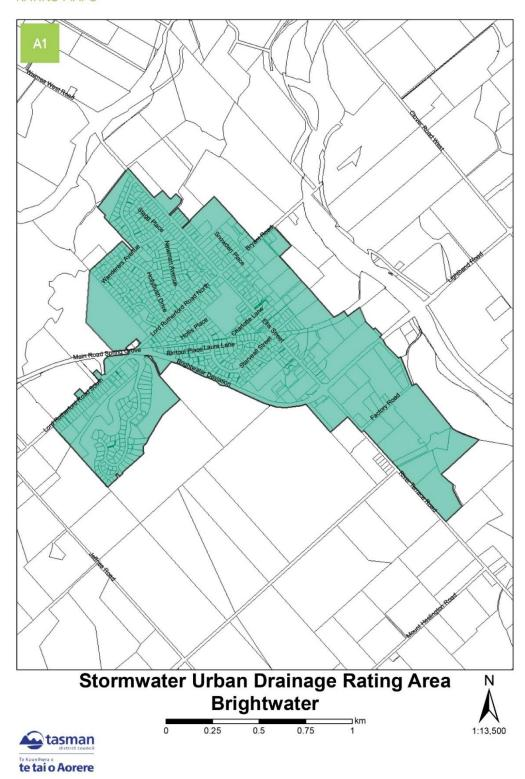
RATING MAPS INDEX

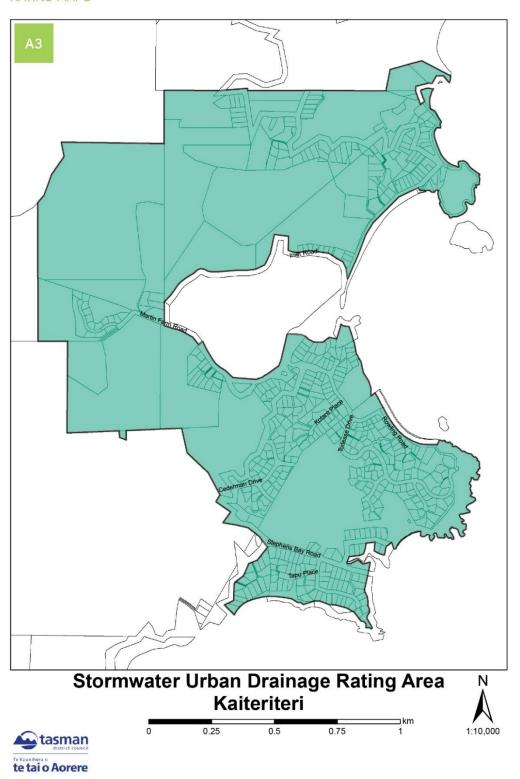
| RATING MAP NAME | MAP REFERENCE |
|---|---------------|
| STORMWATER URBAN DRAINAGE RATING AREA | |
| Brightwater | A1 (page 41) |
| Collingwood | A2 (page 42) |
| Kaiteriteri | A3 (page 43) |
| Ligar Bay – Tata Beach | A4 (page 44) |
| Māpua – Ruby Bay | A5 (page 45) |
| Motueka | A6 (page 46) |
| Murchison | A7 (page 47) |
| Patons Rock | A8 (page 48) |
| Põhara | A9 (page 49) |
| Richmond | A10 (page 50) |
| St Arnaud | A11 (page 51) |
| Tākaka | A12 (page 52) |
| Tapawera | A13 (page 53) |
| Tasman | A14 (page 54) |
| Wakefield | A15 (page 55) |
| HAMAMA RURAL WATER SUPPLY RATING AREA | B1 (page 56) |
| MOTUEKA FIREFIGHTING WATER SUPPLY RATING AREA | C1 (page 57) |
| TĀKAKA FIREFIGHTING WATER SUPPLY COMMERCIAL CBD RATING AREA | D1 (page 58) |
| TÄKAKA FIREFIGHTING WATER SUPPLY RESIDENTIAL RATING AREA | D2 (page 59) |
| TĀKAKA FIREFIGHTING WATER SUPPLY REST OF GOLDEN BAY RATING AREA | D3 (page 60) |
| WAI-ITI DAM RATING AREA | E1 (page 61) |
| RIVER RATING AREA X AND Y | F1 (page 62) |
| RIVER RATING AREA X, Y, AND Z | F2 (page 63) |
| MOTUEKA BUSINESS RATING AREA A AND B | G1 (page 64) |
| MOTUEKA BUSINESS RATING AREA A AND B – DETAIL MAP | G2 (page 65) |

RATING MAPS INDEX (CONT.)

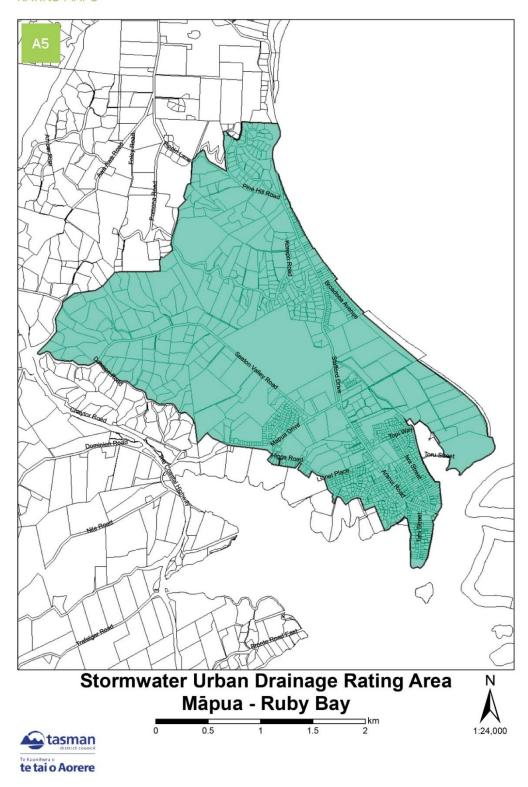
| RATING MAP NAME | MAP REFERENCE |
|--|---------------|
| RICHMOND BUSINESS RATING AREA | H1 (page 66) |
| RUBY BAY STOPBANK RATING AREA | I1 (page 67) |
| MĀPUA STOPBANK RATING AREA | J1 (page 68) |
| TORRENT BAY RATING AREA A | K1 (page 69) |
| TORRENT BAY RATING AREA B | K2 (page 70) |
| REFUSE – RECYCLING RATING AREA: | |
| Brightwater – Waimea | L1 (page 71) |
| Collingwood | L2 (page 72) |
| Kaiteriteri | L3 (page 73) |
| Korere Tophouse | L4 (page 74) |
| Ligar Bay – Tata Beach | L5 (page 75) |
| Mārahau | L6 (page 76) |
| Motueka | L7 (page 77) |
| Moutere | L8 (page 78) |
| Põhara | L9 (page 79) |
| Richmond | L10 (page 80) |
| Riwaka | L11 (page 81) |
| St Arnaud | L12 (page 82) |
| Tākaka | L13 (page 83) |
| Tapawera | L14 (page 84) |
| Upper Tākaka | L15 (page 85) |
| Wakefield | L16 (page 86) |
| GOLDEN BAY COMMUNITY BOARD RATING AREA | M1 (page 87) |
| MOTUEKA COMMUNITY BOARD RATING AREA | N1 (page 88) |
| WAIMEA COMMUNITY DAM ZONE OF BENEFIT RATING AREA | O1 (page 89) |

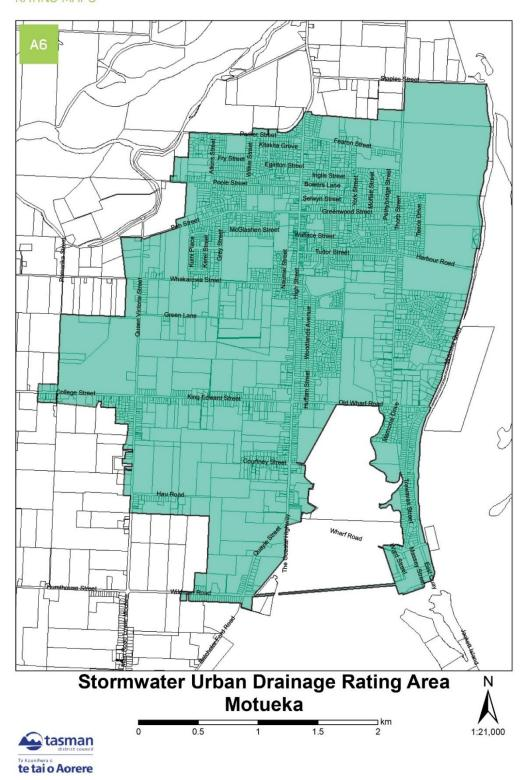


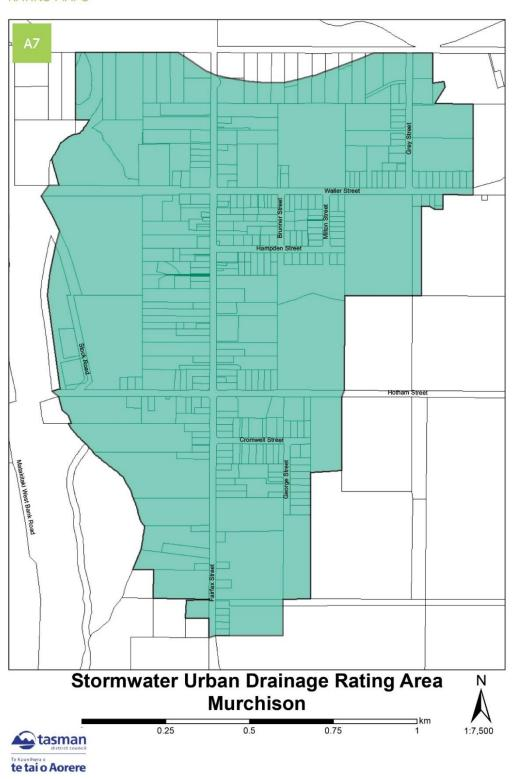




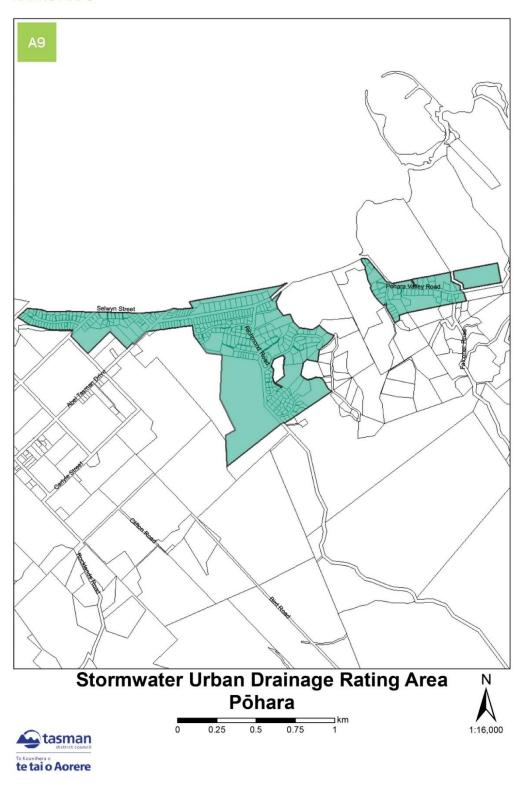


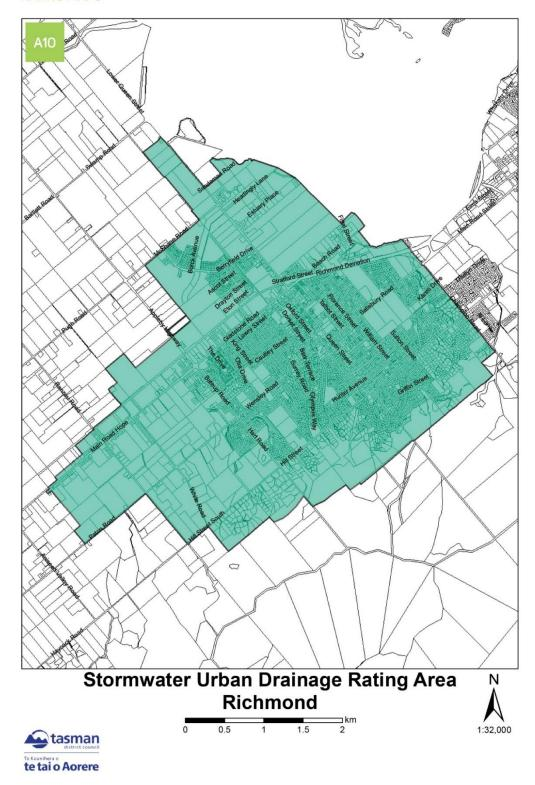


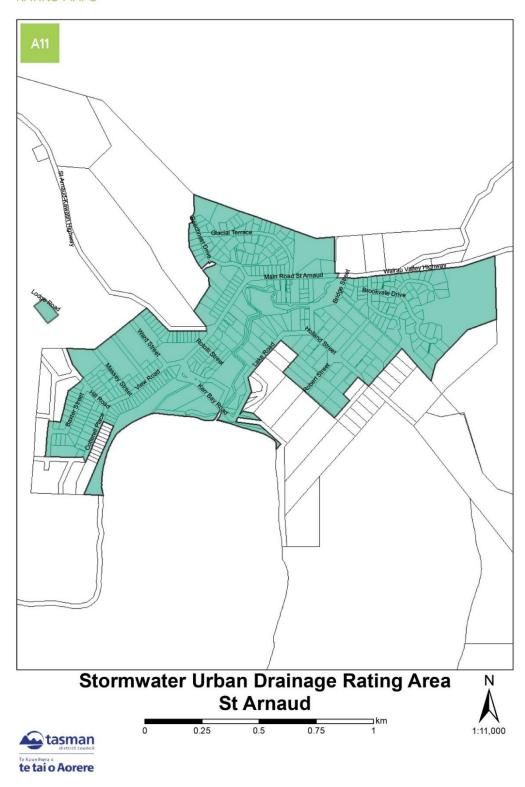


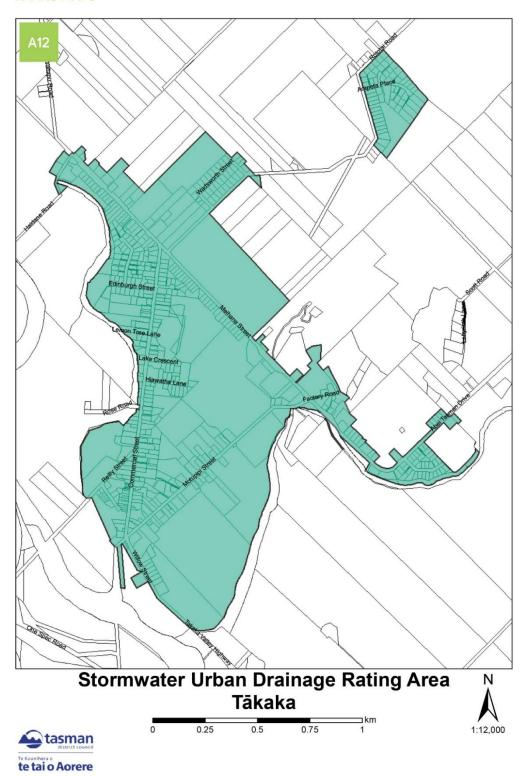


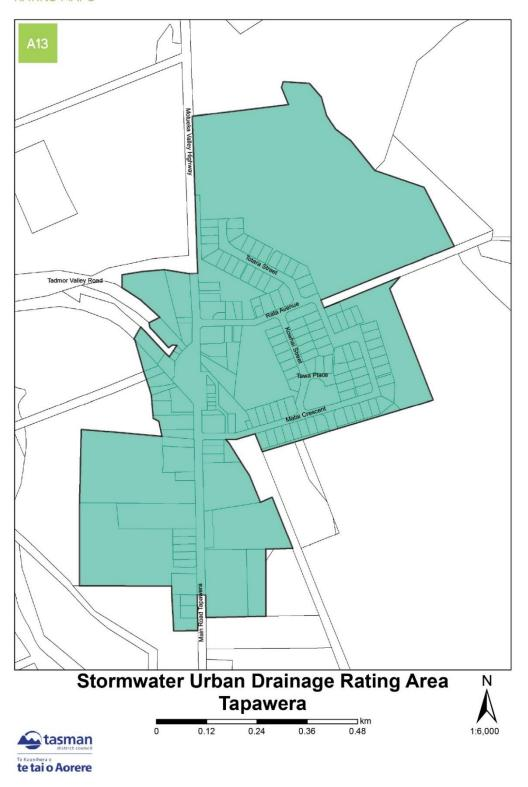




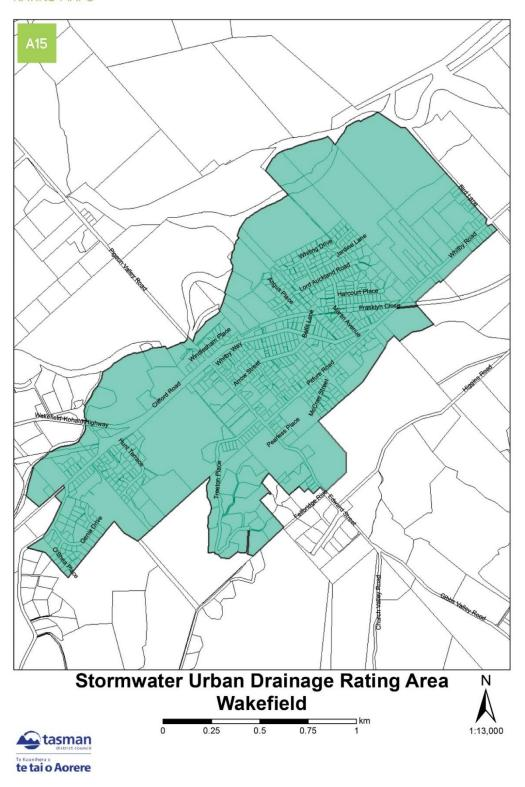


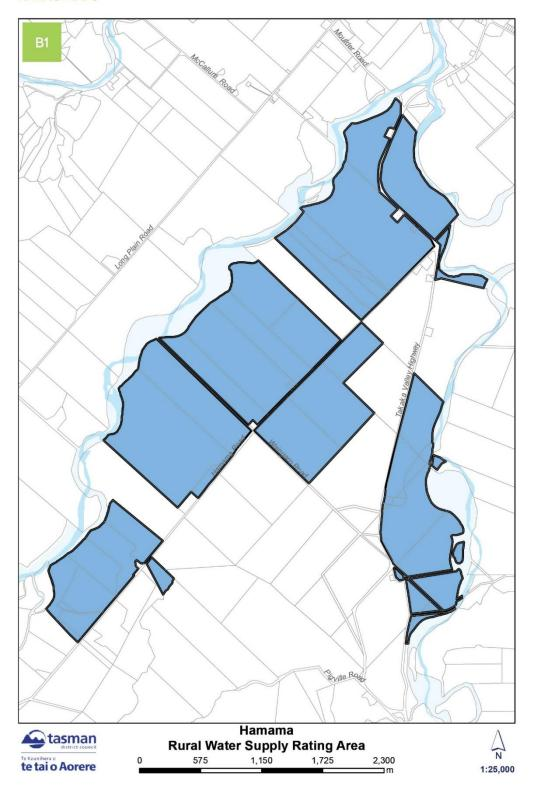


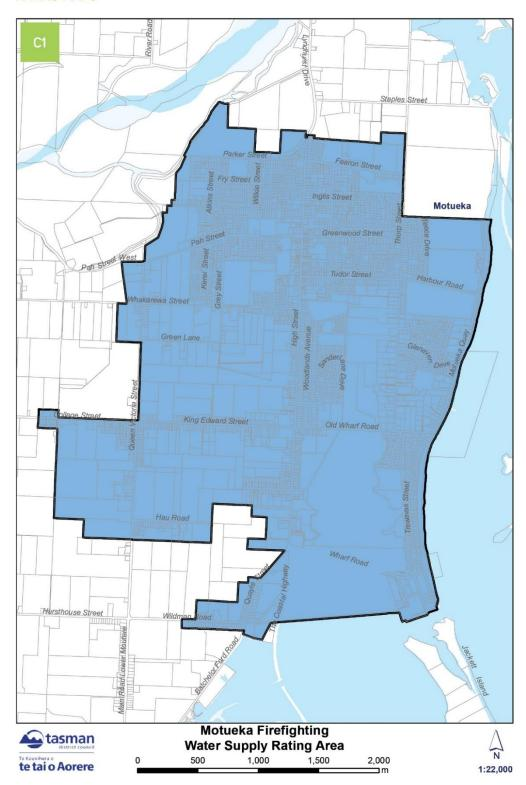


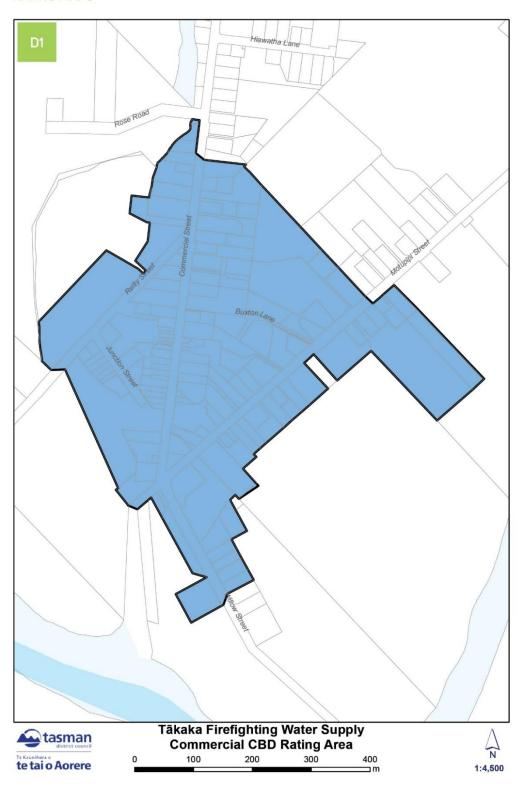


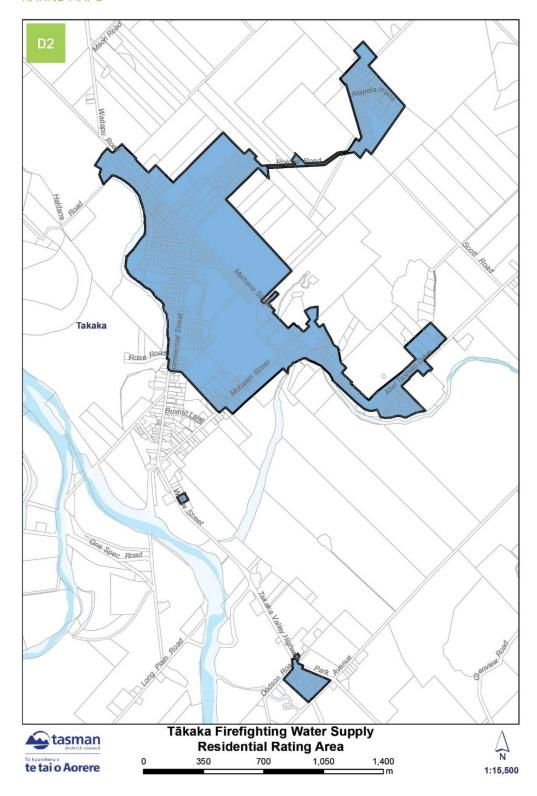


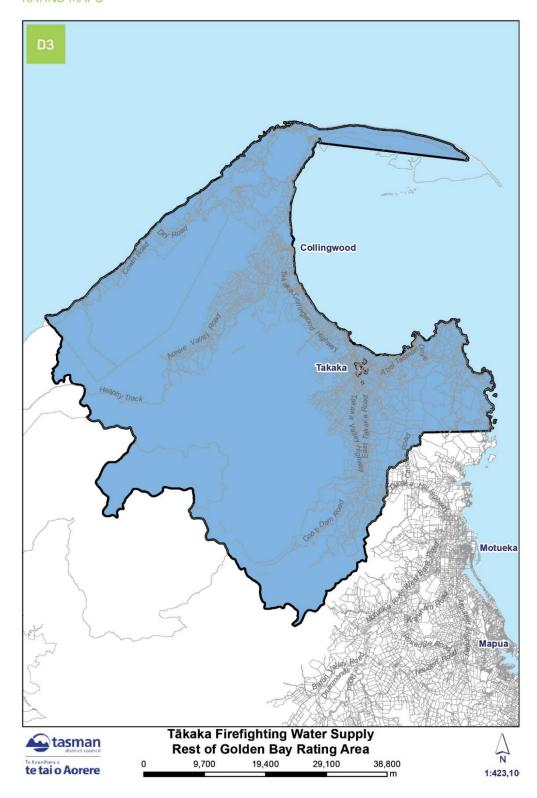


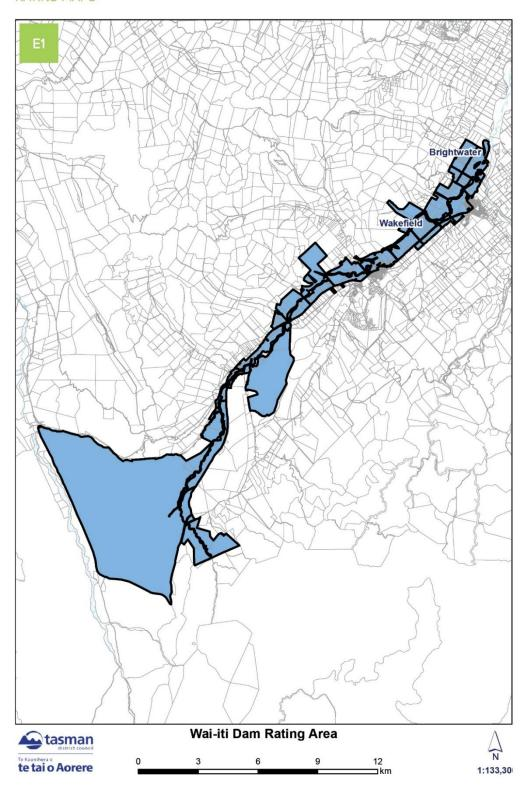


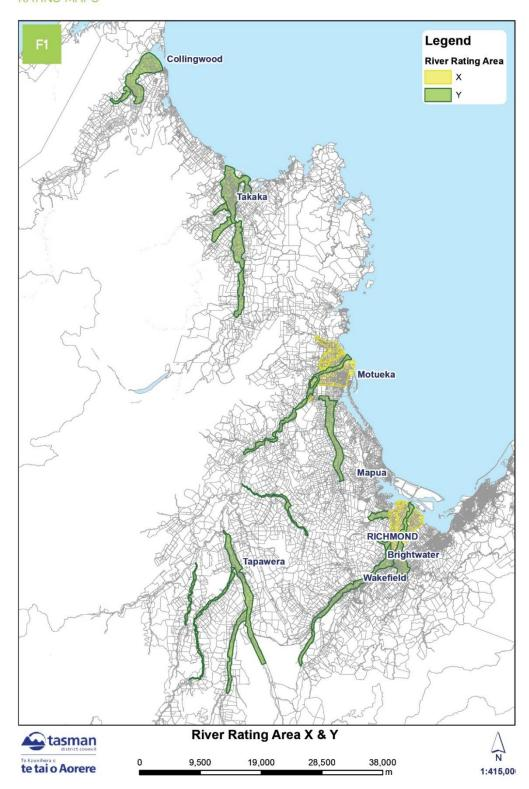


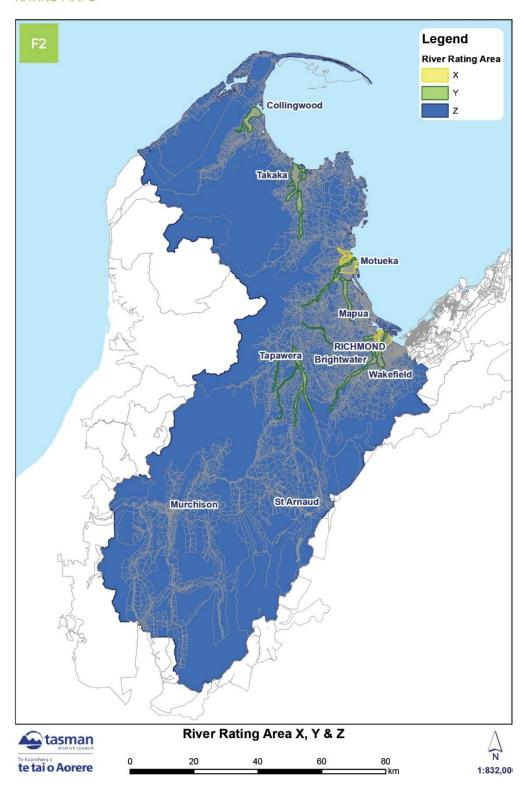




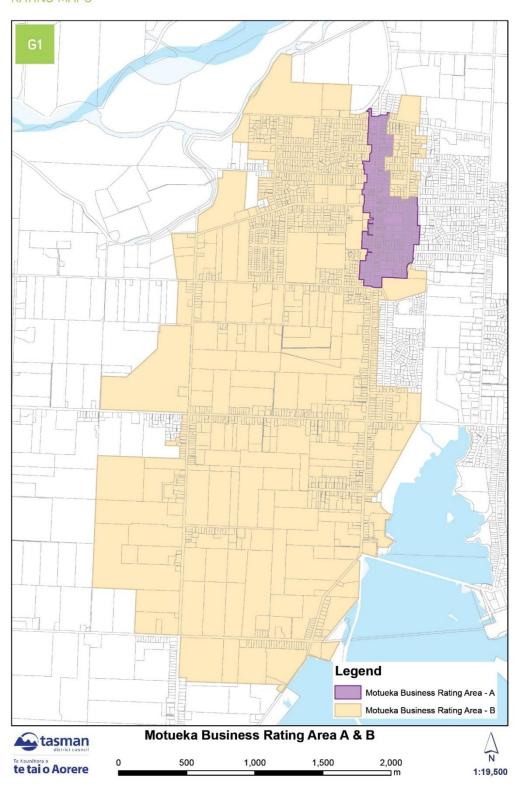


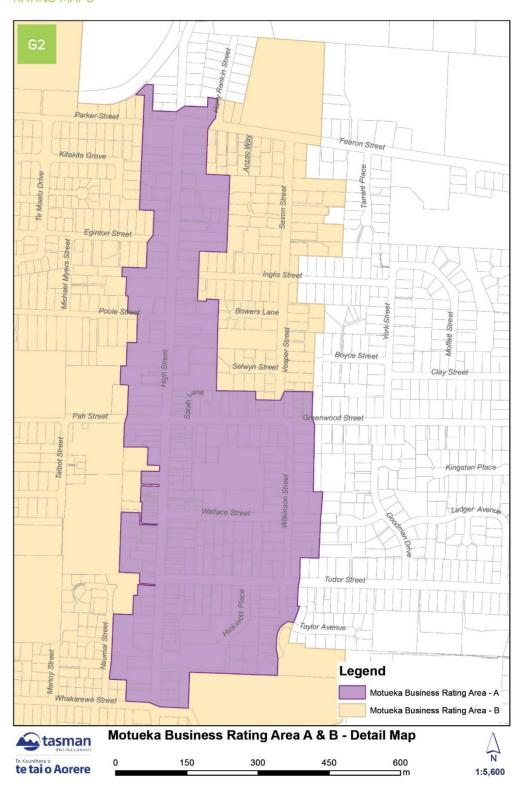


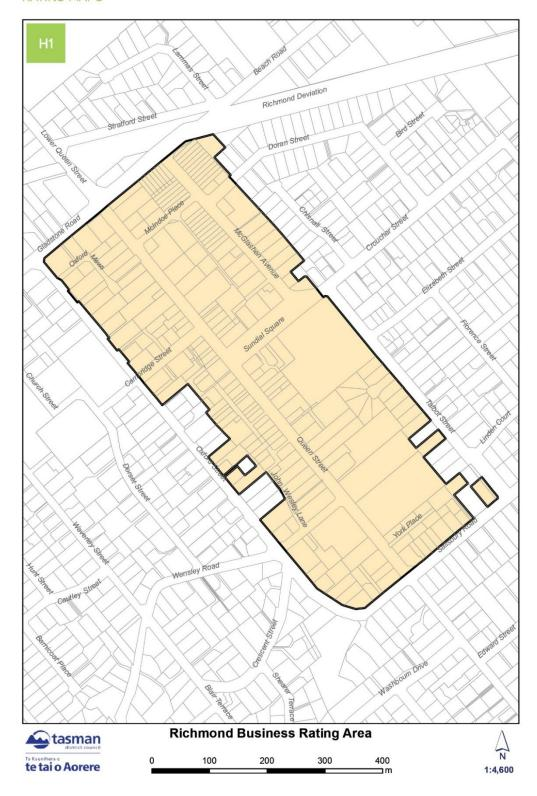




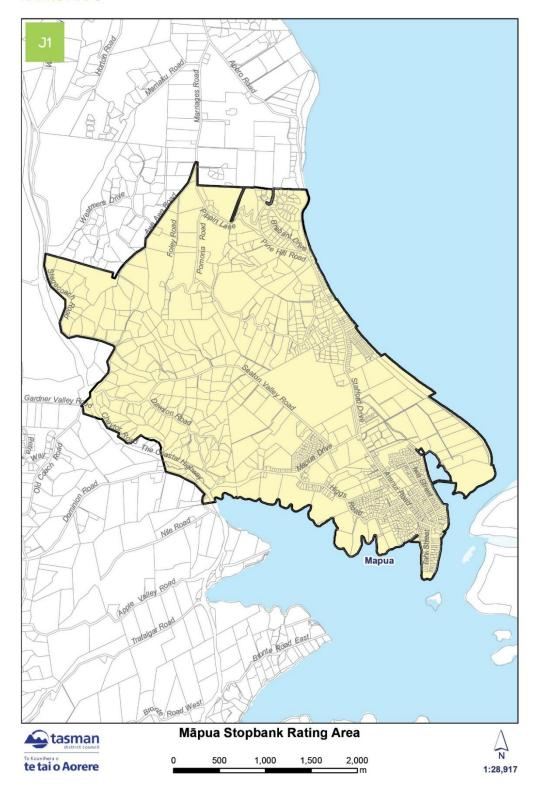
(7961)\\\\961)\\\961)\\\\961)\\\\961)\\\\961)\\\\961)\\\961)\\\\961)\\\961)\\\961)\\\961)\\\961)\\\961)\\\961)\\\961)\\\961)\\\\961)\\961)\\\961)\\\961)\\961)\\\961)\\961)\\\961)\\961)\\\961)\\961)\\\961)\\96

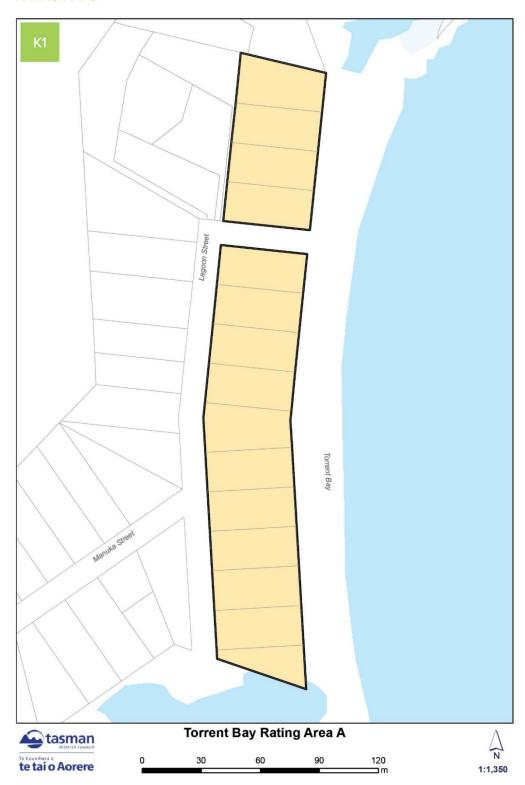


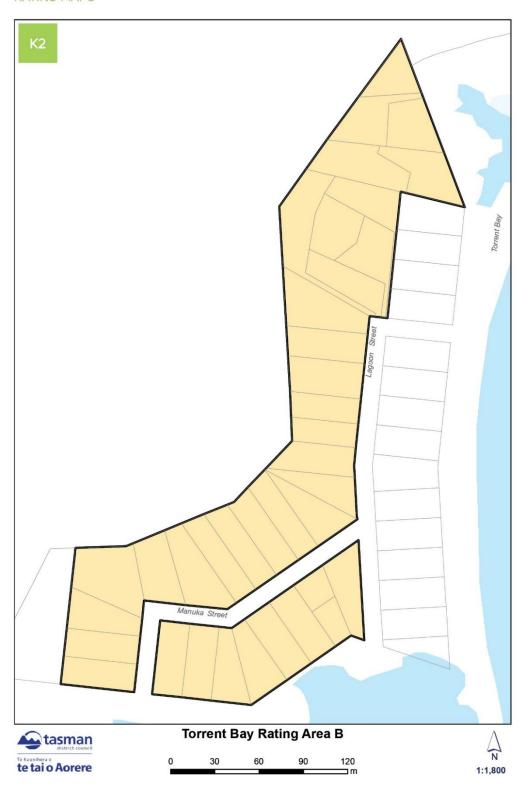


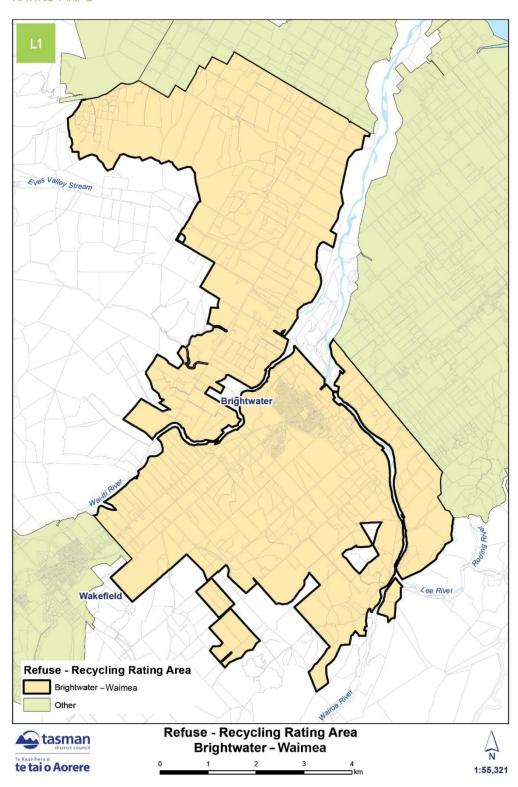


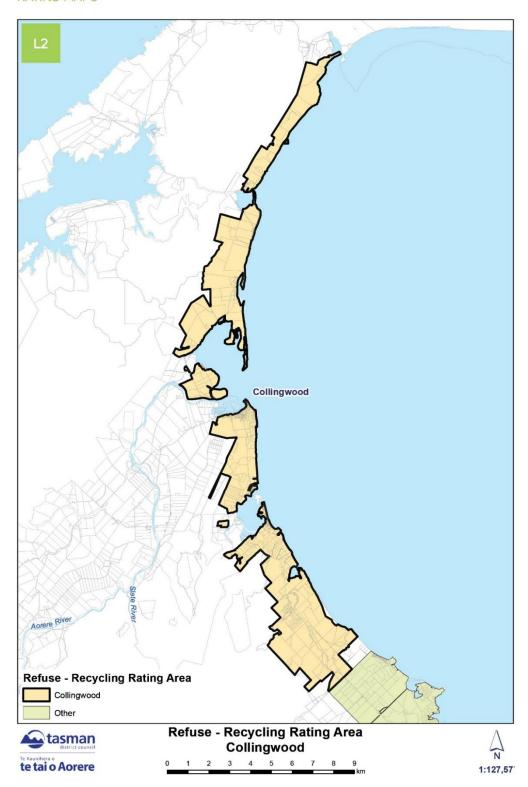


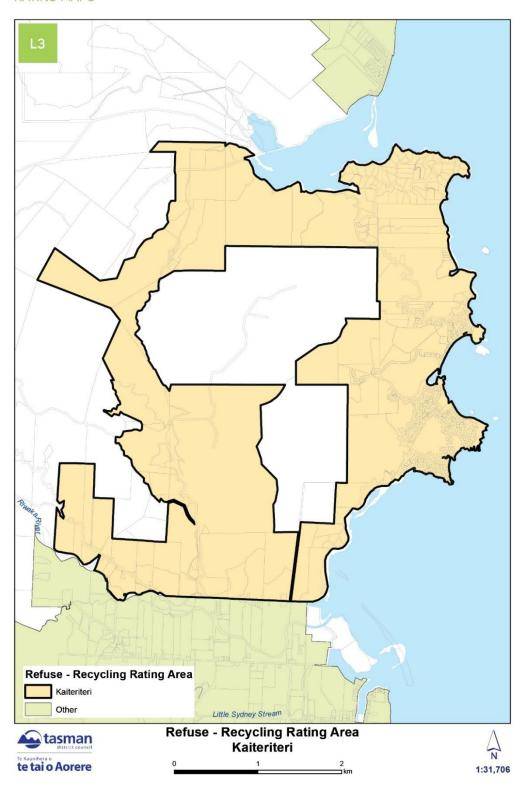


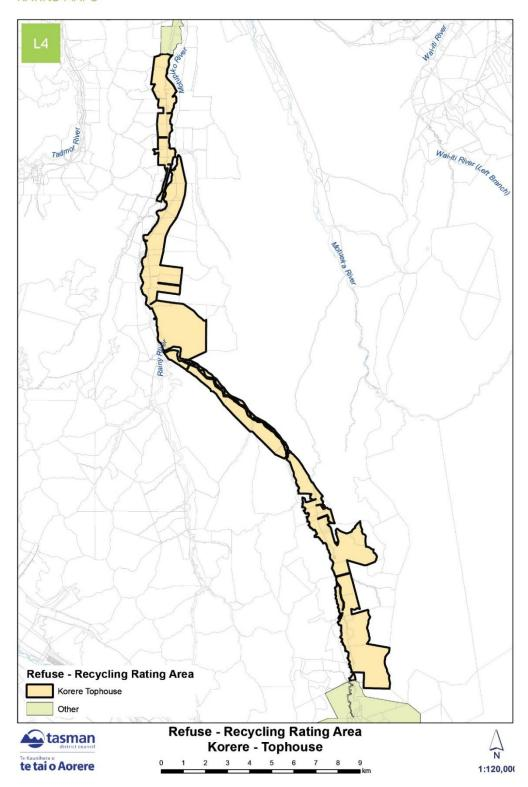


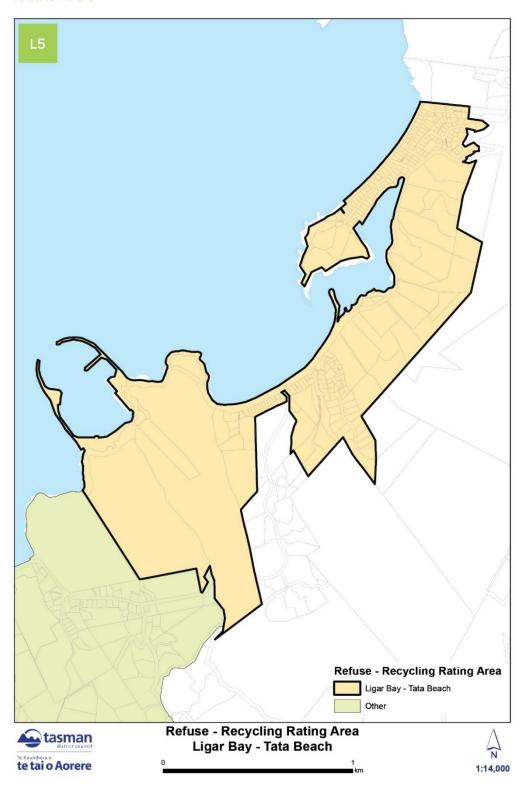


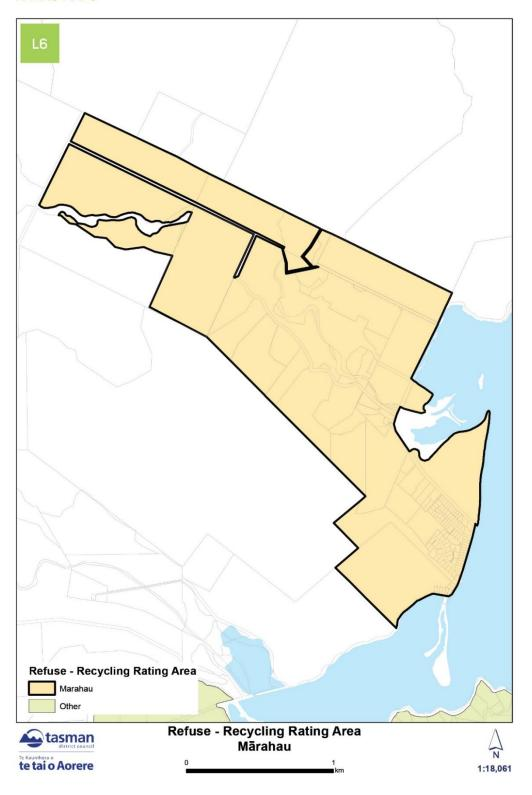


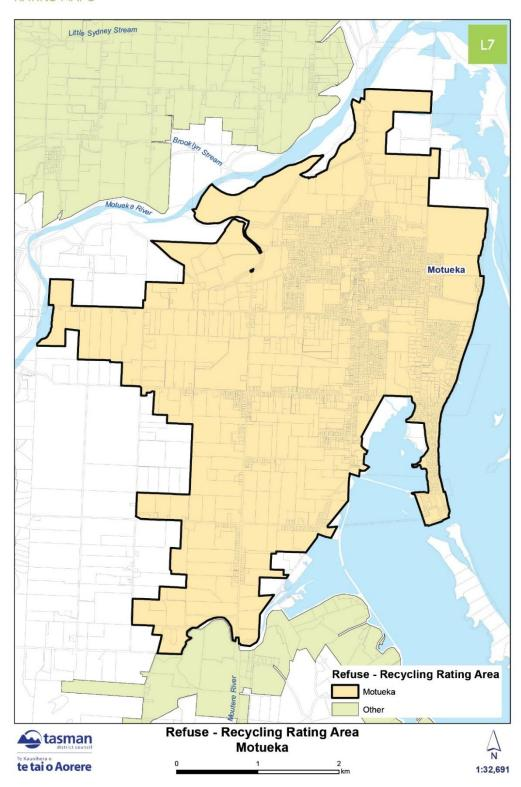


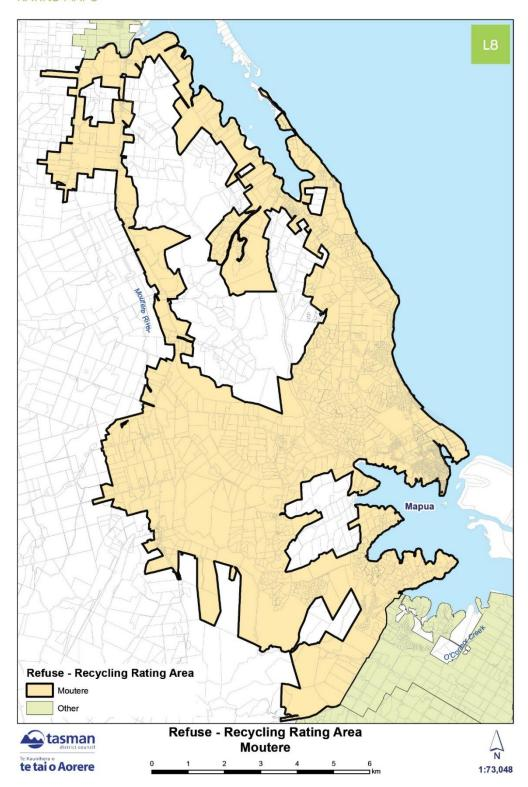


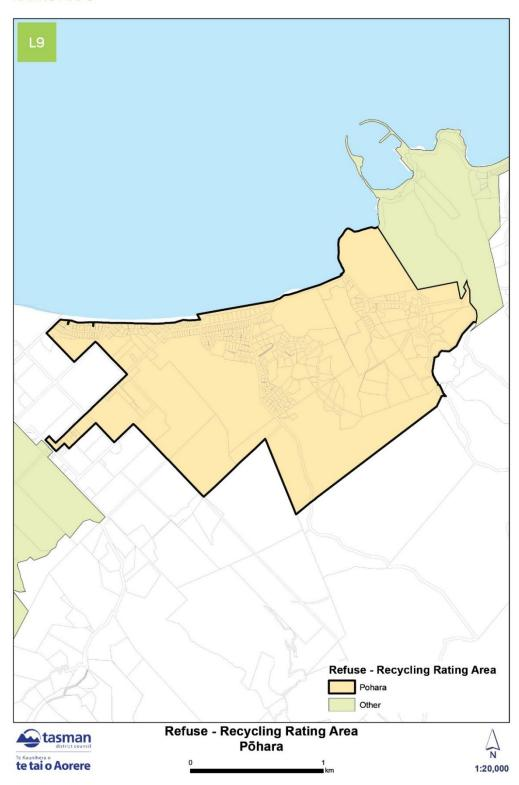


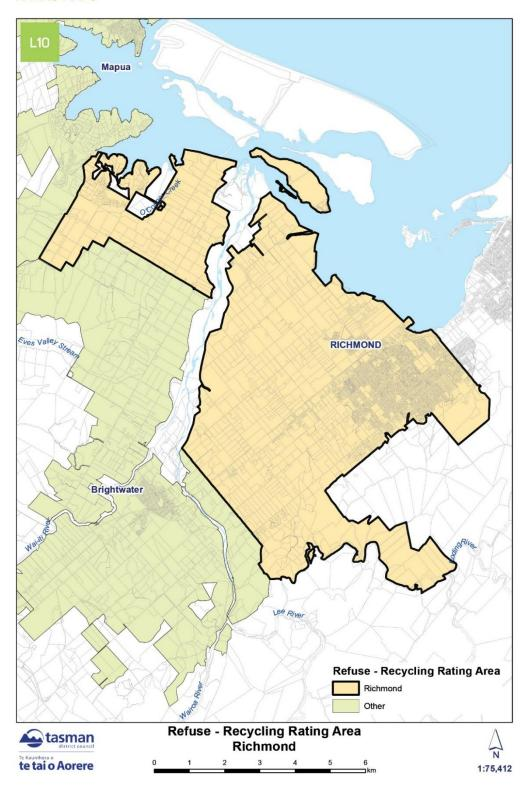


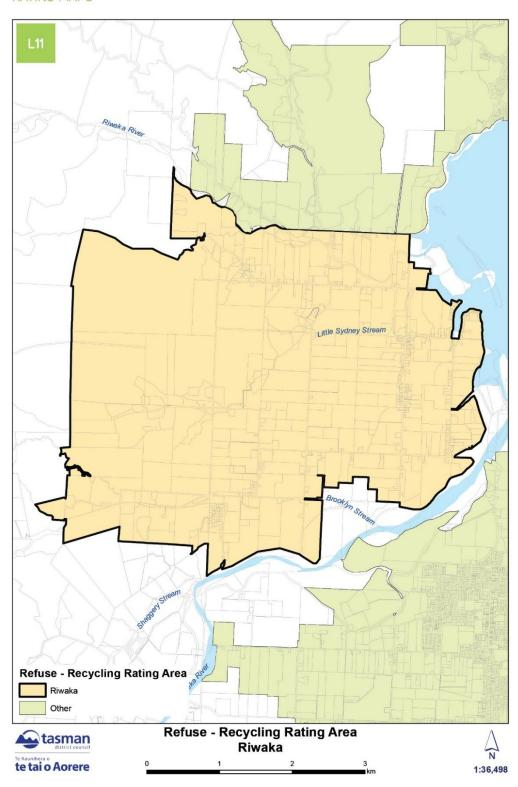


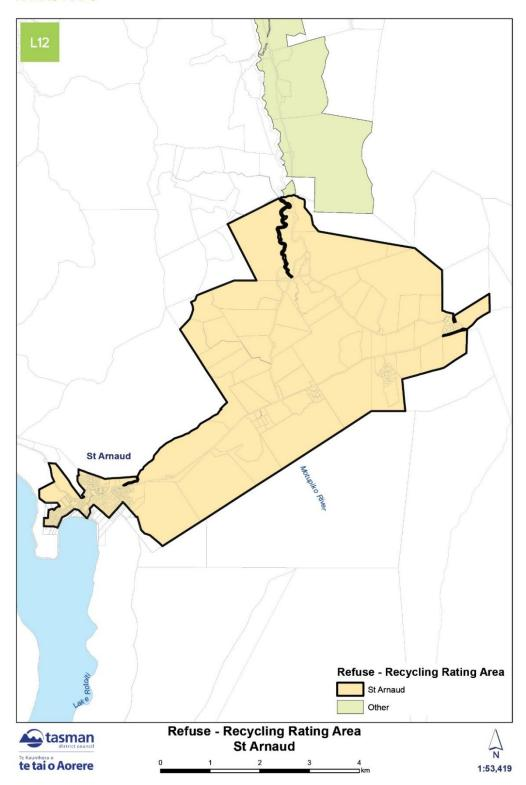


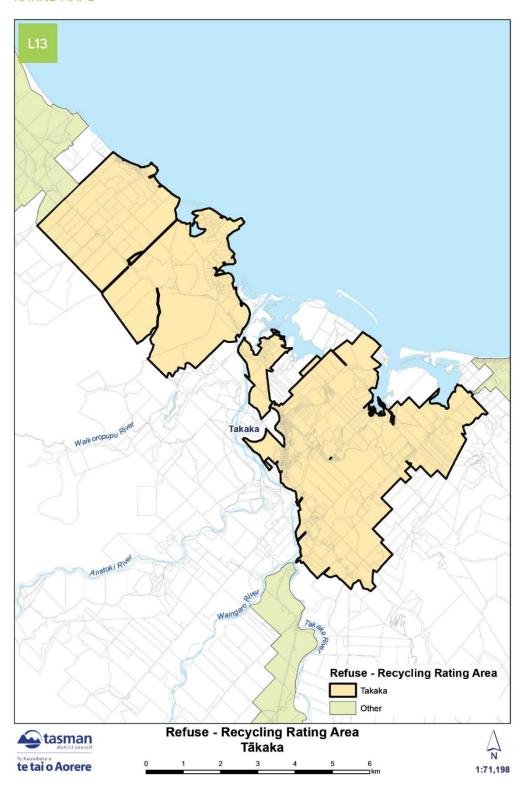












(7967)\$\$(7967)(967)\$\$(7967)(967)\$\$(7967)(967)\$\$(7967)(967)\$\$(1967)(967)\$\$(1967)

